
# OWOSSO Planníng Commíssíon



Specíal Meetíng 7:00pm, Monday, August 8, 2016 Owosso Cíty Councíl Chambers

# AGENDA Owosso Planning Commission Special Meeting

Monday, August 8, 2016 at 7:00 p.m. Council Chambers – Owosso City Hall Owosso, MI 48867

CALL MEETING TO ORDER:

PLEDGE OF ALLEGIANCE:

ROLL CALL:

APPROVAL OF AGENDA: August 8, 2016

COMMUNICATIONS:

- 1. Staff memorandum.
- 2. PC minutes from July 25, 2016.
- 3. Site plan application 201 E. Mason.
- 4. Staff site plan report 201 E. Mason.

COMMISSIONER/PUBLIC COMMENTS:

#### PUBLIC HEARINGS:

1. None.

SITE PLAN REVIEW:

1. 201 E. Mason – American Legion.

#### BUSINESS ITEMS:

1. None.

ITEMS OF DISCUSSION:

1. None.

COMMISSIONER/PUBLIC COMMENTS:

# ADJOURNMENT: Next meeting will be Monday, August 22, 2016

#### <u>Commissioners, please call Sue at 725-0544 if you will be unable to attend the meeting on Monday,</u> <u>August 8, 2016.</u>

[The City of Owosso will provide necessary reasonable auxiliary aids and services, such as signers for the hearing impaired and audiotapes of printed materials being considered at the meeting, to individuals with disabilities at the meeting/hearing upon seventy-two (72) hours notice to the City of Owosso. Individuals with disabilities requiring auxiliary aids or services should contact the City of Owosso by writing or calling the following: Amy Kirkland, City Clerk, 301 W. Main St, Owosso, MI 48867 (989) 725-0500]. The City of Owosso website is: www.ci.owosso.mi.us

#### Affirmative Resolutions Owosso Planning Commission Special Meeting Monday, August 8, 2016 at 7:00 p.m. Council Chambers – Owosso City Hall Owosso, MI 48867

Resolution 160808-01
Motion:
Support:
The Owosso Planning Commission hereby approves the agenda of August 8, 2016 as presented.
Ayes: Nays:
Approved: Denied:
Resolution 160808-02
Motion: Support:
The Owosso Planning Commission hereby approves the minutes of July 25, 2016 as presented.
Ayes:
Nays:
Approved: Denied:
Resolution 160808-03
Motion: Support:
The Owosso Planning Commission hereby approves the application for site plan review for 20 <sup>-7</sup> E. Mason Street as applied and attached hereto in plans dated August 2, 2106.
OR
The Owosso Planning Commission hereby denies the application for site plan review for 201 E Mason Street as applied and attached hereto in plans dated August 2, 2016 based on the following criteria:
Ayes:
Nays: Approved: Denied:

#### Resolution 160808-03

Motion: \_\_\_\_\_\_ Support: \_\_\_\_\_\_

The Owosso Planning Commission hereby adjourns the August 8, 2016 meeting, effective at \_\_\_\_\_pm.

Ayes: \_\_\_\_\_\_ Nays: \_\_\_\_\_

Approved: \_\_\_\_ Denied: \_\_\_\_

### **CITY OF OWOSSO, MICHIGAN**

#### SITE PLAN REVIEW APPLICATION AND CHECKLIST

Approval of the site plan is hereby requested for the following parcel(s) of land in the City of Owosso. This application is submitted with three (3) copies of the complete site plan and payment of the appropriate review fees. Applicant shall also submit a digital version of the site plan to the community development director. Application must be filed least 25 days prior to a scheduled planning commission meeting for staff review and proper notices.

Accompanying any site plan required hereunder, the applicant shall provide from a licensed engineer soil borings at the proposed construction site to ascertain bearing capacity of foundations soils at the time of footing excavation to certify such soil conditions meet or exceed design capacity of the foundation to support the proposed structure. These requirements shall comply with policies of the City of Owosso, copies of which can be obtained from the Building Department.

The attached checklist has been completed to certify the data contained on the site plan. If the required data has not been provided, the appropriate box has been checked with a statement of explanation on why the data has not been provided. I understand that if my site plan is deemed to be incomplete, it may be returned by the City for revisions without being forwarded to the Planning Commission for consideration, until such time as the requirements have been adequately met. By signing this application, the applicant hereby grants full authority to the City of Owosso, its agents, employees, representatives and/or appointees to enter upon the undersigned lands/parcel(s) for the purposes of inspection and examination.

Application Filed On: \_\_\_\_\_\_\_\_25, 2016

Application Transmitted by City On:

# Property Details:

. .

- 1. Name of Proposed Development: AMERICAN LEGION POST 57 CANOPY + PATIO
- 2. Property Street Address: 201 E. MASON STREET
- 3. Location of Property: On the (north,) south (east,) west side) of CORNER of Street, between E. MASON ST. and N. PARK ST. Streets.
- 4. Legal Description of Property:  $\frac{\#050-470-010-017-00}{10-017-00}$
- 5. Site Area (in acres and square feet): <u>9360 4 = 0.21 ACRES</u>
- 6. Zoning Designation of Property: <u>B-3</u> <u>HISTORICAL DISTRICT</u>

#### Ownership:

- 1. Name of Title/Deed Holder: AMERICAN LEGION POST 57
- 2. Address: \_\_\_\_\_ 201 E. MASON ST., OW0550, MI 48867
- 4. Fax No:
- 5. Email address: OWOSSO AMERICAN LEGION POST 57 @ FRONTICR. COM

# **Applicant:**

- 1. Applicant (If different from owner above): <u>PERRIN CONSTRUCTION CO., INC.</u>
- 2. Address: BBBB E. LANSING RD, DURAND, MI 48429
- 3. Telephone No: 989 288 6046 / 989 239 1723 Scott PERRIN
- 989-288-2731 4. Fax No:

	Fo @ PERTIN CONSTRUCTION • US potential buyer/lease holder/potential lessee/other): <u>CONTRACTOR</u>	
		-
Architect/Surveyor/Enginee	er preparing site plan:	
1. Name of Individual: _		
		_
		-
PLEASE NOTE:		
LLC establishments must hav	ve a current plan of operation.	
Review Fees:	Paid: Yes/No	
*Site Plan Review Fees: \$15	50.00 (may be more if it requires review from outside firm)	
Total Fees: \$		
	>	
	$\rho$ $\rho$ $\rho$ $\rho$ $\rho$ $\rho$	
		•
	2 Jam Currethens Commander	-
Signature of Applicant	Date Jam Currenter Commander Signature of Deed/Title Holder Date 7/2	51
Signature of Applicant	Date Jam (unothers Commander Signature of Deed/Title Holder Date 7/2	5 5
Signature of Applicant Please provide an overview		57
Please provide an overview	w of the project:	51
Please provide an overview <u>NEW CANOPY AT E</u>	w of the project: Exterior NW Corner of BLDG & Concrete	51
Please provide an overview <u>NEW CANOPY AT E</u>	w of the project:	5 /
Please provide an overview <u>NEW CANOPY AT E</u>	w of the project: Exterior NW Corner of BLDG & Concrete	5 /
Please provide an overview <u>NEW CANOPY AT E</u>	w of the project: Exterior NW Corner of BLDG & Concrete	57
Please provide an overview <u>NEW CANOPY AT E</u>	w of the project: Exterior NW Corner of BLDG & Concrete	57
Please provide an overview <u>NEW CANOPY AT E</u>	w of the project: Exterior NW Corner of BLDG & Concrete	57
Please provide an overview <u>NEW CANOPY AT E</u>	w of the project: Exterior NW Corner of BLDG & Concrete	
Please provide an overview <u>NEW CANOPY AT E</u>	w of the project: Exterior NW Corner of BLDG & Concrete	
Please provide an overview <u>NEW CANOPY AT E</u>	w of the project: Exterior NW Corner of BLDG & Concrete	
Please provide an overview <u>NEW CANOPY AT E</u>	w of the project: Exterior NW Corner of BLDG & Concrete	
Please provide an overview <u>NEW CANOPY AT E</u>	w of the project: Exterior NW Corner of BLDG & Concrete	
Please provide an overview <u>NEW CANOPY AT E</u>	w of the project: Exterior NW Corner of BLDG & Concrete	
Please provide an overview <u>NEW CANOPY AT E</u>	w of the project: Exterior NW Corner of BLDG & Concrete	
Please provide an overview <u>NEW CANOPY AT E</u>	w of the project: Exterior NW Corner of BLDG & Concrete	

# SITE PLAN REVIEW CHECKLIST

Check the appropriate line. If item is marked as 'not provided', attach detailed explanation.

• 1

lte	m	Provided	Not Provided
	Site location Map.	X	
2.	North arrow, scale (one (1) inch equals fifty (50) feet if the subject		
	property is less than three (3) acres and one (1) inch equals one hundred		
	(100) feet if three (3) acres or more.	X	
3.	Revision dates.	NIA	
4.	Signature and Seal of Architect/Surveyor/Engineer.		
5.	Area of site (in acres and square feet).	X	
6.	Boundary of the property outlined in solid line.	<u> </u>	
7.	Names, centerline and right-of-way widths of adjacent streets.	X	
8.	Zoning designation of property.	X	
9.	Zoning designation and use of adjacent properties.	<u> </u>	
10	Existing and proposed elevations for building(s) parking lot areas and		· <u>·</u>
	drives.		
11	. Direction of surface water drainage and grading plan and any plans for		· · ·
	storm water retention/detention on site.	X	
12	. Required setbacks from property lines and adjacent parcels.	X	
	. Location and height of existing structures on site and within 100 feet of		
	the property.		
14	. Location and width of existing easements, alleys and drives.	_ ≫	
	. Location and width of all public sidewalks along the fronting street		
	right-of-way and on the site, with details.	<u> </u>	
16	. Layout of existing/proposed parking lot, with space and aisle dimensions.		
17	. Parking calculations per ordinance.	<u>x</u>	
18	. Location of all utilities, including but not limited to gas, water, sanitary		
	sewer, electricity, telephone.	<u> </u>	<u></u>
19	Soil erosion and sedimentation control measures during construction.		
20	. Location and height of all exiting/proposed fences, screens, walls or		
	other barriers.	X	
21	. Location and details of dumpster enclosure and trash removal plan.		
22	. Landscape plan indicating existing/proposed trees and plantings along		,
	frontage and on the site.		<u>_M/A_</u>
23	. Notation of landscape maintenance agreement.	<del>_</del> _	<u>N/A</u>
24	. Notation of method of irrigation.		_N/A_
25	. Lighting plan indicating existing/proposed light poles on site, along site's		
	frontage and any wall mounted lights.		<u></u>
	a. Cut-sheet detail of all proposed light fixtures.		
26	. Architectural elevations of building (all facades). Identifying height,		
	Materials used and colors.	<u> </u>	<u></u>
27	. Existing/proposed floor plans.	<u>    X      </u>	
	. Roof mounted equipment and screening.		NA
29	. Location and type of existing/proposed on-site signage.		_N/A_
30	. Notation of prior variances, if any.		<u>N/A</u>
31	. Notation of required local, state and federal permits, if any.	. <u> </u>	N/A_
			•

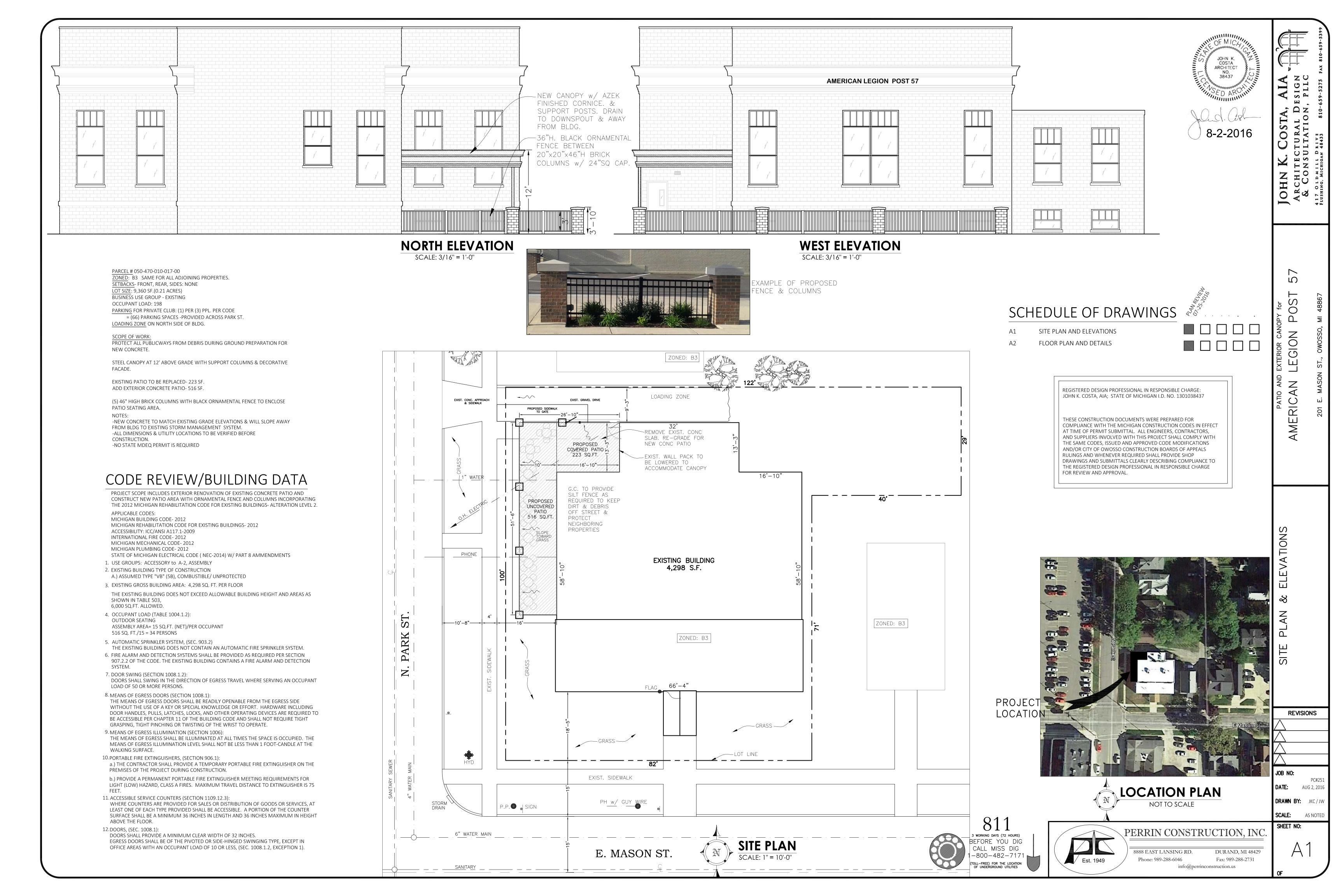
'32. Additional information or special data (for some sites only) a. Environmental Assessment Study. b. Traffic Study. Trip Generation. c. Hazardous Waste Management Plan.		
33. For residential development: a schedule indicating number of dwelling		
units, number of bedrooms, gross and usable floor area, parking provid	led,	N/A
total area of paved and unpaved surfaces.	<u> </u>	<u> </u>
34. LLC establishments must have a current Plan of Operation.		N/A_
35. Is property in the floodplain?		•
36. Will this require MDEQ permitting?		N/A
37. Performance Bond – when required.		NA

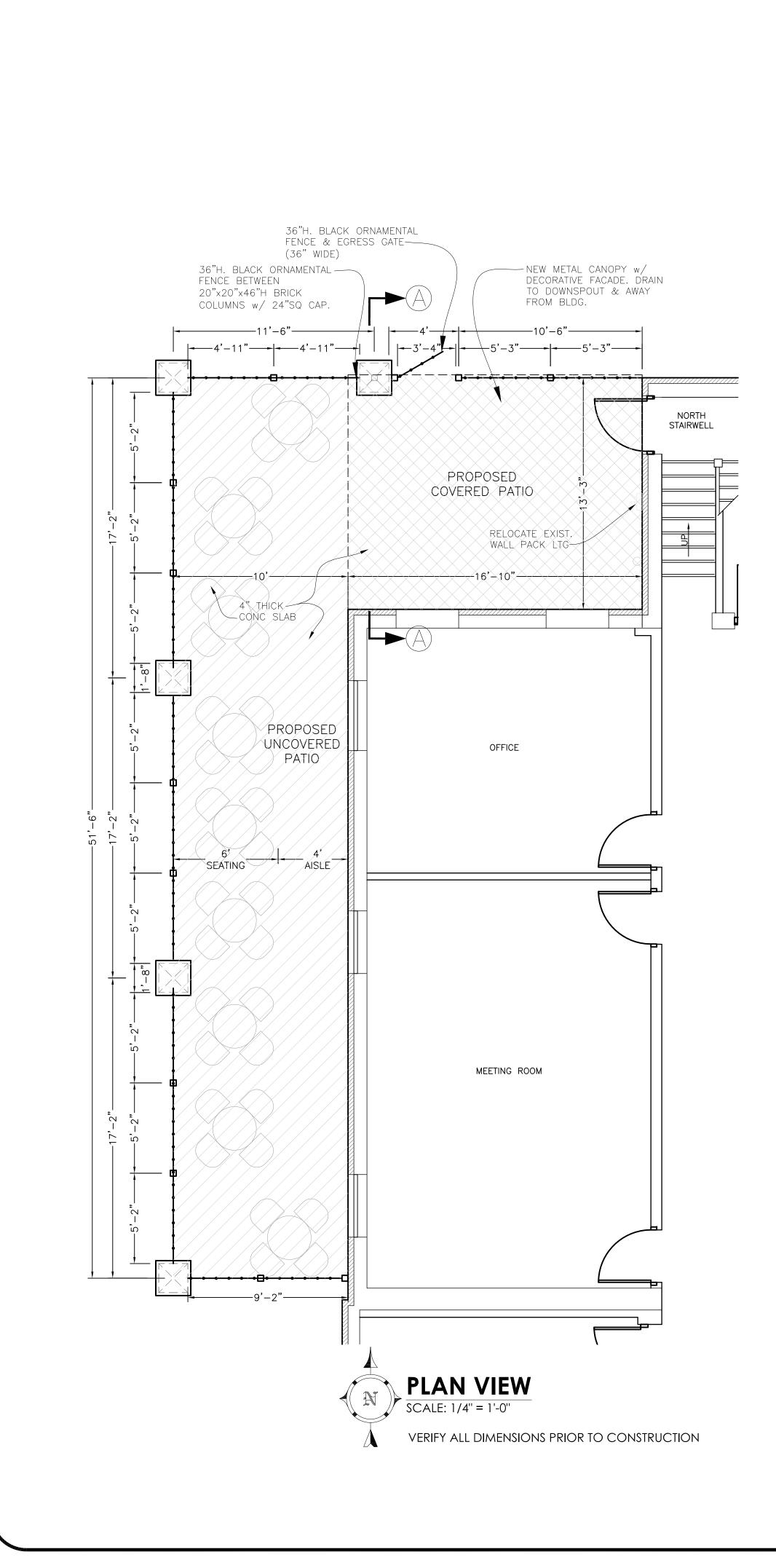
\*Additional data deemed necessary to enable to completion of an adequate review may be required by the Planning Commission, City and/or its consultants.

# Site Plan Review Application Deadline Dates

Deadline Date	Planning Commission	
April 29, 2016	May 23, 2016	
June 2, 2016	June 27, 2016	
June 30, 2016	July 25, 2016	
July 29, 2016	August 22, 2016	
September 1, 2016	September 26, 2016	
September 29, 2016	October 24, 2016	
November 3, 2016	November 28, 2016	
November 17, 2016	December 12, 2016	

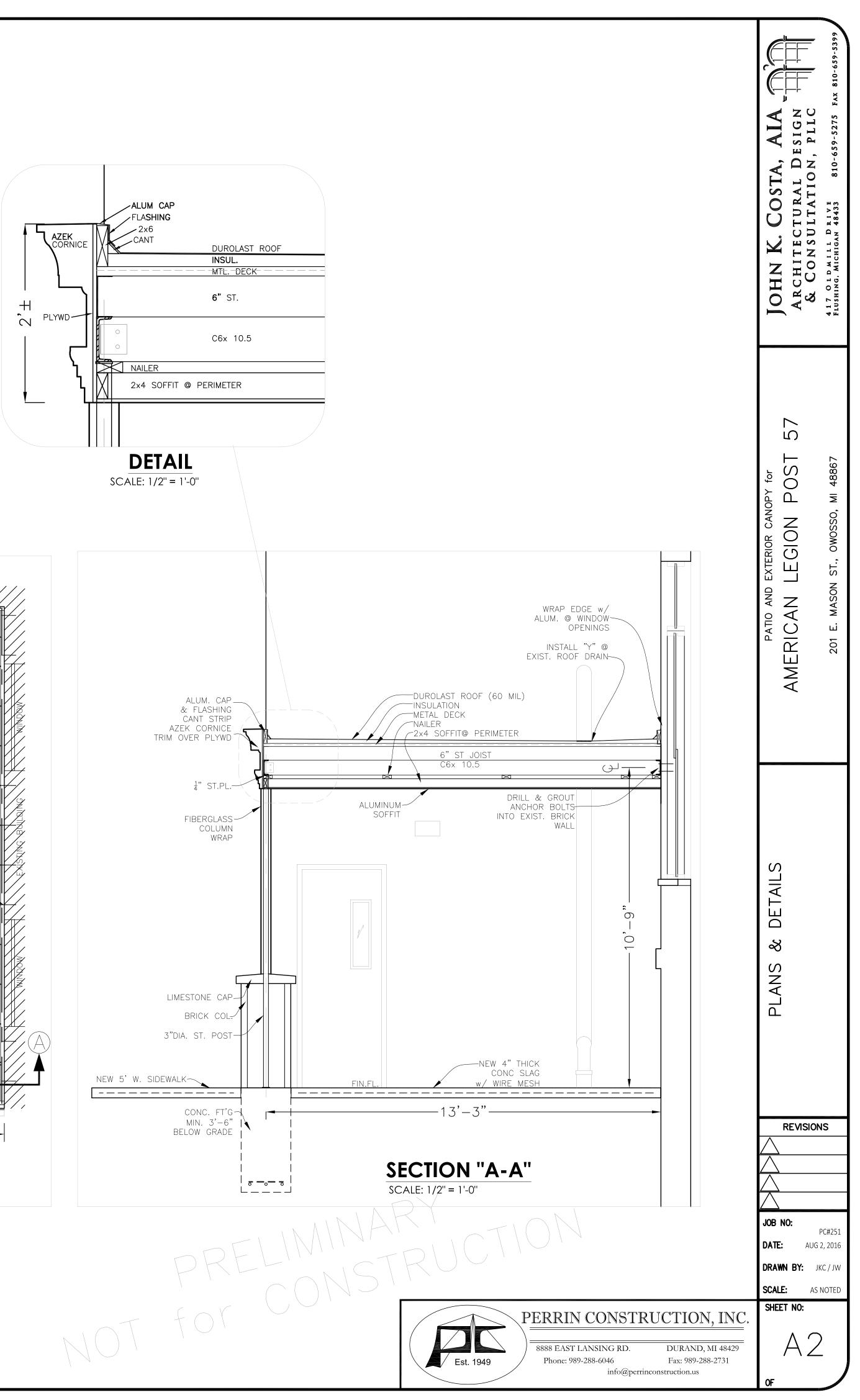
Deadline Date	Planning Commission	
December 30, 2016	January 23, 2017	
February 2, 2017	February 27, 2017	
March 2, 2017	March 27, 2017	
March 30, 2017	April 24, 2017	_
April 28, 2017	May 22, 2017	
June 1, 2017	June 26, 2017	
June 30, 2017	July 24, 2017	
August 3, 2017	August 28, 2017	
September 1, 2017	September 25, 2017	
September 29, 2017	October 23, 2017	
November 2, 2017	November 27, 2017	
November 17, 2017	December 11, 2017	

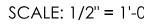


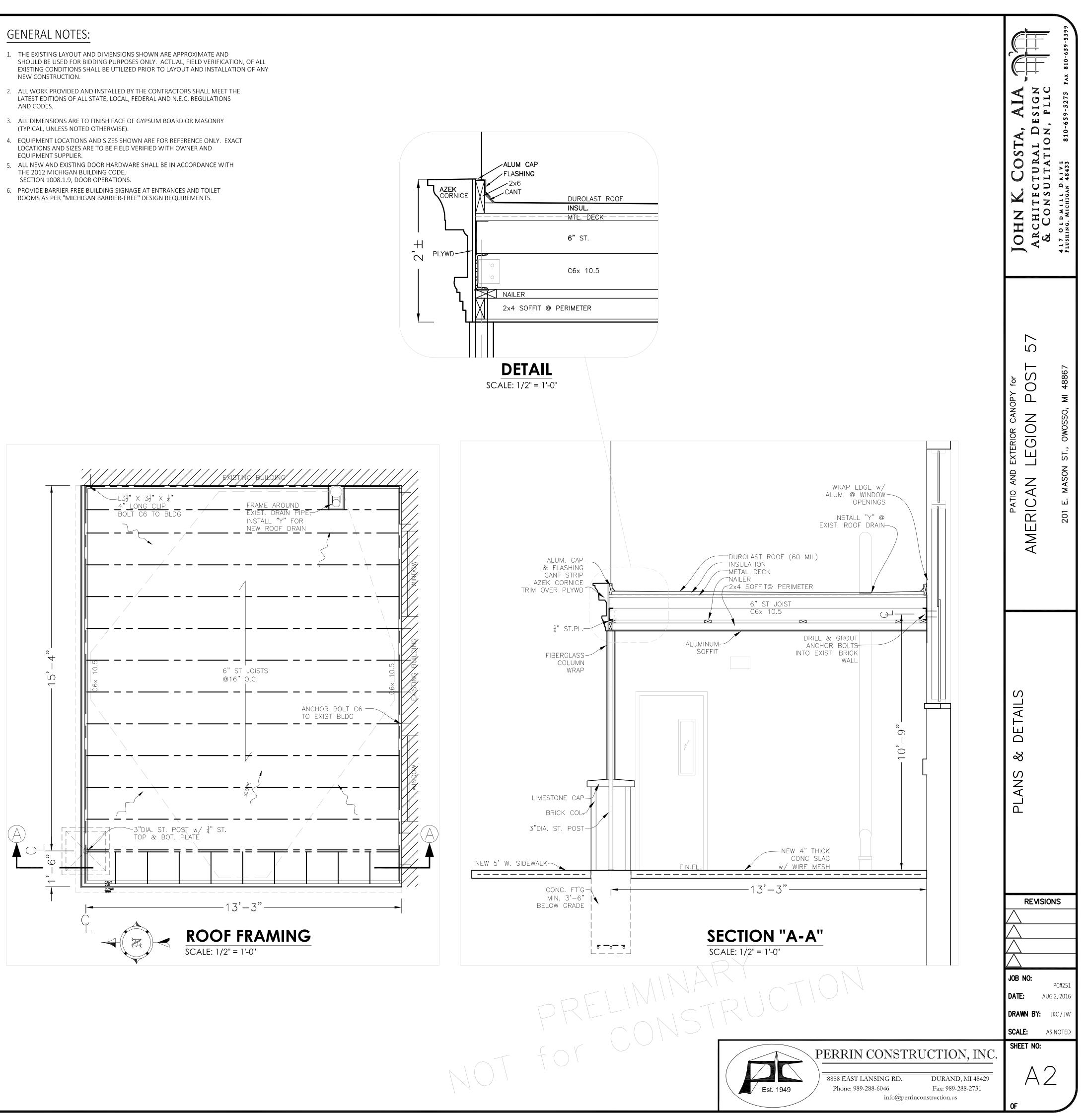


- SHOULD BE USED FOR BIDDING PURPOSES ONLY. ACTUAL, FIELD VERIFICATION, OF ALL EXISTING CONDITIONS SHALL BE UTILIZED PRIOR TO LAYOUT AND INSTALLATION OF ANY NEW CONSTRUCTION.

- LOCATIONS AND SIZES ARE TO BE FIELD VERIFIED WITH OWNER AND
- THE 2012 MICHIGAN BUILDING CODE,







#### City of Owosso Planning Commission Staff Report

2016
commission
ntenegro, asst. city manager/director of community development
approval request

# PETITIONER'S REQUEST AND BACKGROUND MATERIALS

Location 201 E Mason

#### Surrounding land uses and zoning

	LAND USE	ZONING
North	Business	B-3
East	Business	B-3
South	Business	B-3
West	Business	В-3

#### Comparison chart

	EXISTING	PROPOSED
Zoning	B-3	Same
Gross lot area	4,298 Square feet	Same
Setbacks- Front yard Side yard Rear yard	None(p) None None(m)	Same Same None(m)
Parking	No Change	No Change

\*Notes to schedule

(p) There shall be no specific height limitation in a CBD district; provided, however, that prior to the issuance of a building permit for any structure over thirty-five (35) feet in height, the council, after recommendation of the planning commission, shall make a finding that any such excessive height will not be detrimental to the light, air or privacy of any other structure or use currently existing or approved for construction and that fire protection can be provided by the city. In approving a height in excess of thirty-five (35) feet, the council may follow the standard in floor area ratio set forth below:
(1) In the CBD district, the maximum floor area ratio for a zoning lot shall not exceed 4.0.
(2) For each square foot of plaza provided on a zoning lot, the total area permitted by the floor area ratio, set forth above, may be increased by three (3) square feet.

(m) Loading space shall be provided in the rear yard in the ratio of at least ten (10) square feet per front foot of building and shall be computed separately from the off-street parking requirements; except in the

instance of O-1 districts, loading space shall be provided in the ratio of five (5) square feet per front foot of building. Where an alley exists or is provided at the rear of buildings, the rear building setback and loading requirements may be computed from the center of said alley.

# Planning background

Perrin Construction, acting on behalf of the American Legion Post 57, is in the process of developing a site plan for the planned construction of a patio and canopy of 201 E Mason, American Legion.

1. A building permit will be required for the proposed work.

# Utilities

No comment on site plan at this time.

# Engineering

1. The surface water runoff will negatively affect the public sidewalk. The proposed changes will create more rain runoff across the public sidewalk. The changes demonstrate drainage into a landscaped divider from the sidewalk, however, the developer or designer should investigate what may be done to control the runoff and send it to an underground drainage system.

# Building

No changes requested at this time. Full building plan review will be performed when construction documents are received.

#### NOTICE OF SPECIAL MEETING

**NOTICE IS** hereby given that the Chairman of the City of Owosso Planning Commission has called a **SPECIAL MEETING OF THE CITY OF OWOSSO PLANNING COMMISSION FOR MONDAY, AUGUST 8, 2016 AT 7:00 P.M. AT THE OWOSSO CITY HALL COUNCIL CHAMBERS,** 301 West Main Street, Owosso, Michigan for the purpose of the following:

Site Plan Review – 201 E Mason, American Legion Post 57

Amy K. Kirkland, CMC Owosso City Clerk

The City of Owosso will provide necessary auxiliary aids and services, such as signers for the hearing impaired and audiotapes of printed materials being considered at the meeting, to individuals with disabilities at the meeting/hearing upon seventy-two (72) hours notice to the City of Owosso. Individuals with disabilities requiring auxiliary aids or services should contact the City of Owosso by writing or calling the following: Amy K. Kirkland, City Clerk, 301 West Main Street, Owosso, MI 48867 or at (989) 725-0500. The City of Owosso is also located on the Internet at <u>www.ci.owosso.mi.us</u>.